

Contents

Welcome

How to use this guide

The First People of Nillumbik

Map of Heritage Sites

Arts & Culture

- 1 Victorian Artists Supplies
- 2 Dunmoochin
- 3 Eltham Library
- 4 Montsalvat
- 5 Moor-rul Viewing Platform

Local Cemeteries

- 6 Arthurs Creek Cemetery
- 7 Eltham Cemetery
- 8 Hurst Family Cemetery
- 9 Kangaroo Ground Cemetery
- 10 Nillumbik Cemetery
- 11 Queenstown Cemetery

Living in Nillumbik

12 Alistair Knox Park

- 13 Arthurs Creek Mechanics Institute
- 14 Christmas Hills Mechanics Institute
- 15 Eltham Justice Precinct
- 16 Flying Squirrel Hotel
- 17 Monash Bridge
- 18 Maroondah Agueduct, Research
- 19 Plenty Heritage Park
- 20 St Andrews Hotel
- 21 St Andrews School & Wadambuk
- 22 St Margaret's Anglican Church
- 23 Sugarloaf Reservoir

Historic Houses & Museums

- 24 Allwood House
- 25 Andrew Ross Museum
- 26 Edendale Farm
- 27 Ellis Cottage
- 28 Shillinglaw Cottage
- 29 Yarrambat Heritage Museum

Industry

- 30 Batman Tree
- 31 Charnwood
- 32 Golden Mines

- 33 St Andrews Community Market
- 34 Trestle Bridge & Railway
- 35 Union Mine & Diamond Creek Mine

Memorials

- General Christmas Hills War Memorial
- 37 Diamond Creek War Memorial
- 38 Eltham Avenue of Honour
- 39 Eltham War Memorial
- 40 Hurstbridge Memorial Park
- 41 Panton Hill Firefighters Memorial Park
- 42 Plenty War Memorial Gates
- 43 Kangaroo Ground War Memorial Park
- 44 Strathewen Bushfire Memorial
- 45 The Blacksmiths' Tree

Walking Trails

- 46 Hurstbridge Heritage Trail
- 47 Gawa Resource Trail
- 48 Smiths Gully–St Andrews Nature History Trail
- 49 Ye Olde Yarrambat Walk

Self Guided Driving Tours

Photographic acknowledgments

Contributors & Links to Historical Societies

Welcome to the land of the Wurundjeri Woiwurrung people.

Nillumbik Shire is within the traditional lands of the *Wurundjeri willam* clan, our clan.

They were among the first to witness the colonial settlement of Port Phillip and the dispossession of our Country. But we survived.

Our heritage places are etched into the Nillumbik landscape. These are the artefact scatters, scarred trees, quarries, stone traps and other cultural places which connect us to our ancestral lives. Our stories of colonial settlement, *Coranderrk* and coming back onto Country is echoed in the hills around us.

You can share our journey by walking along the *Birrarung* and other waterways. This is the route we walked for thousands of years to meet with our neighbours, harvest our food and resources, or hold ceremonies.

On this Country, we follow Bunjil's lore. We protect our land and waterways. We protect our heritage. We ask that you do the same.



The First People of Nillumbik

This is an ancient land with a rich and deep human history stretching back thousands of years. If we are not of Indigenous heritage, it is important to remember that we are here as guests on this land where the first people of Nillumbik, the *Wurundjeri willam*, lived, loved, played, fished and farmed, and that their knowledge of this place is as complete as anything we have seen.

We should know that the places spoken of in the following pages are underpinned by Wurundjeri stories that signify a rich and complex culture that has survived.

The two moieties of the Woiwurrung people are *Bunjil* the Wedge-tailed Eagle, and *Waa* the Crow.
Wurundjeri are *Waa*.

In the Dreaming, **Bunjil** is the creation ancestor who created the landscape and the men (*Kulin*), while **Waa** is considered protector of Country and *Kulin* alike.

Pallian the Bat exists in the water and it was he who made life in the oceans, rivers, creeks and created the first women.

The clear imprints of the Wurundjeri are still there for those with the eyes to see.

An ancient *iuk* (eel) trap still exists at the end of an Eltham South road, at a race in *Birrarung* (the Yarra River). This trap fed generations of women, men and children who bent to the water to scoop out their catch. Scar trees remember *Koorong*, bark canoes, pushing out into lagoons.

These Koorong carved with greenstone axes from Wil-im-ee Moor-ring (Mount William) – a precious item traded into the lands of present-day New South Wales and South Australia. Murnong (yam daisies) flower in autumn, recalling harvest. The roasting of the tubers over coals, the pulling apart and swallowing of their sweet flesh.

Listen, if you can, to the dark waters of the lagoon that still endures near the Diamond Creek; they whisper of a time where groups of Wurundjeri would camp there, back when the lagoons were more plentiful, and the fish and birds were many. This place was called *Nillumbik* originating from the Woiwurrung language.

At the time when the first Europeans advanced into the Yarra River valley, the people of the Woiwurrung language group (one of five groups that make up the Kulin Nation) occupied lands bounded by the Werribee River, Mount Macedon, Mount William, Port Phillip Bay and across to Mount Baw Baw.

The Wurundjeri of Nillumbik lived in family groups, in their living areas built beside waterways and in the forests and grasslands. They had no idea that they were making history just by living on this land in the way their ancestors had always done. They had no idea of what was to come.

If you ever chance across a special place while walking, say it is in autumn when the air is soft and the smell of eucalypt fills you, think on the Wurundjeri and how they may have seen it. Think about a man such as William Barak, son of Bebejan and Tooterie, the last broadly recognised Ngurungaeta (leader) of the Wurundjeri people who, as a boy, witnessed the arrival of Europeans and the taking of his lands by John Batman in 1835. Know that Barak went on to become a great leader, thinker and documentarian of the Wurundjeri.

Think on Annie Borate, his younger sister, born on the Plenty River. Think about her marriage outside her people into the Kurnai Brataualung tribe of Gippsland in exchange for Lizzie, William Barak's first wife; and the significance of this new alliance to counter the threat of European colonisation. Remember that Borate's descendants live among us – that they survived.

In 2012, the title to *Wil-im-ee Moor-ring* (Mount William) was handed back to the Wurundjeri people by the then Federal Indigenous Affairs Minister, Jenny Macklin. In that same year members of the *Wurundjeri Woi Wurrung Cultural Heritage Aboriginal Corporation* gathered greenstone from the *Wil-im-ee Moor-ring* quarry.

This greenstone was carefully crafted into axeheads, which were bound to silver and black wattle handles with pastes made from those same trees. These axes were carried by Wurundjeri to Plenty Gorge National Park. There, a *Be-al* (river red gum) was scarred and from that tree a *Koorong* was released.



Arts & Culture

- 1 Victorian Artist Supplies
- 2 Dunmoochin
- 3 Eltham Library
- 4 Montsalvat
- 5 Moor-rul Viewing Platform

Local Cemeteries

- 6 Arthurs Creek Cemetery
- 7 Eltham Cemetery
- 8 Hurst Family Cemetery
- 9 Kangaroo Ground Cemetery
- 10 Nillumbik Cemetery
- 11 Queenstown Cemetery

Living in Nillumbik

- 12 Alistair Knox Park
- 13 Arthurs Creek Mechanics Institute
- 14 Christmas Hills Mechanics Institute
- 15 Eltham Justice Precinct
- 16 Flying Squirrel Hotel
- 17 Monash Bridge
- 18 Maroondah Aqueduct, Research
- 19 Plenty Heritage Park
- 20 St Andrews Hotel
- 21 St Andrews School & Wadambuk
- 22 St Margaret's Anglican Church
- Sugarloaf Reservoir

Historic Houses & Museums

- 24 Allwood House
- 25 Andrew Ross Museum
- 26 Edendale Farm
- 27 Ellis Cottage
- 28 Shillinglaw Cottage
- Yarrambat Heritage Museum

Industry

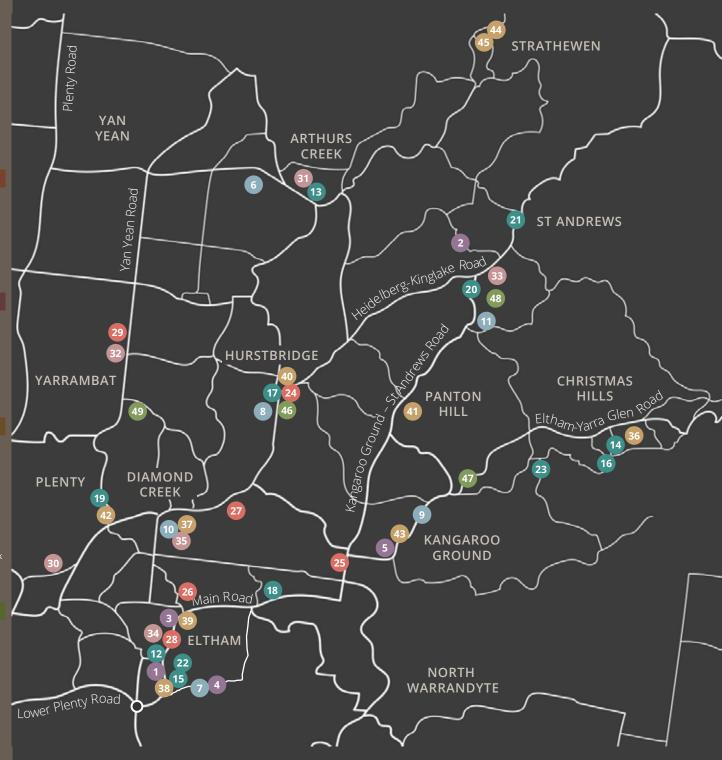
- 30 Batman Tree
- 31 Charnwood
- Golden Mines
- 33 St Andrews Community Market
- 34 Trestle Bridge & Railway
- 35 Union Mine & Diamond Creek Mine

Memorials

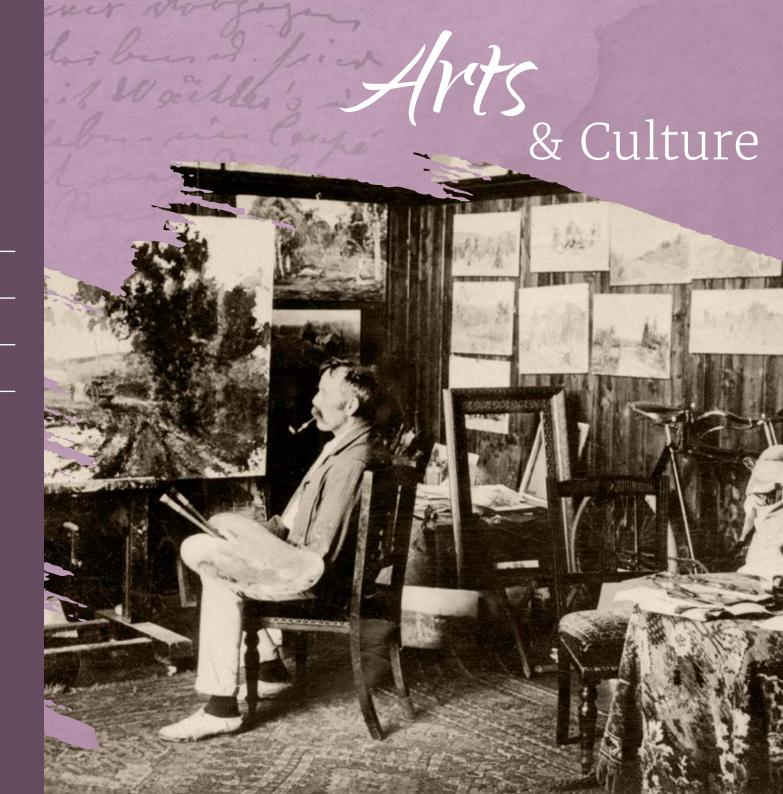
- 36 Christmas Hills War Memorial
- 37 Diamond Creek War Memorial
- 38 Eltham Avenue of Honour
- 39 Eltham War Memorial
- 40 Hurstbridge Memorial Park
- 41 Panton Hill Firefighters Memorial Park
- 42 Plenty War Memorial Gates
- 43 Kangaroo Ground War Memorial Park
- 44 Strathewen Bushfire Memorial
- 45 The Blacksmiths' Tree

Walking Trails

- 46 Hurstbridge Heritage Trail
- 47 Gawa Resource Trail
- 48 Smiths Gully–St Andrews Trail
- 49 Ye Olde Yarrambat Walk



- 1 Victorian Artists Supplies
- 2 Dunmoochin
- 3 Eltham Library
- 4 Montsalvat
- Moor-rul Viewing Platform



Victorian Artists Supplies

715 Main Rd, Eltham

This building was constructed in the 1970s as a residence by Saskia Killingbeck who was associated with Montsalvat.

Operating as an art supply shop since 1987, *Victorian Artists Supplies* is an institution among Nillumbik artists, and serves as an information hub for arts and cultural activities in the Shire.



Open 9am–5.30pm weekdays, 9am–2pm Saturday



Dunmoochin


105 Barreenong Rd, Cottles Bridge

In 1951 Clifton Pugh AO and a group of artists established *Dunmoochin*, one of the first artistic communes in Australia.

Affiliated artists include Rick Amor, Mirka Mora, John Perceval and Fred Williams. The *Dunmoochin* Foundation was established in 1989 as a residential retreat for artists.



Open by appointment only



Eltham Library

Panther Place, Eltham


Construction of the heritage listed mudbrick library began in 1993 with funding from the *Eltham Shire Council* and a Federal Government Local Capital Works Program grant. It was opened in May 1994.

It was designed by Gregory Burgess and won the *Royal Australian Institute of Architects' Institutional Architecture Award* in 1995. The building reflects its parkland setting and contains several interesting aspects in form, features and materials used, both externally and internally.

It is managed by Yarra Plenty Regional Library.



Open daily







Montsalvat

7 Hillcrest Ave, Eltham

Founded in 1934 by Justus Jörgensen, Montsalvat, is Australia's oldest artists' community. Its unique grounds and buildings continue to foster a community that celebrates the arts in all its forms.

Artists, intellectuals, tradespeople and artisans associated with Montsalvat include: Clifton Pugh, Gordon Ford and Joe Hannan, Betty Roland, Matcham Skipper, Sue Vanderkelen, Helen Lempriere, John Busst and Myra Skipper, Percy Leason, Leonard French and Albert Tucker.



Open daily 9am-5pm admission fee













Moor-rul Viewing Platform


Eltham-Yarra Glen Road

Moor-rul was named with the consent of the Wurundjeri Elders. It was the name given in 1840 by Wurundjeri Elder Kuburu when describing the names of the mountains surrounding Yarra Glen.

The platform is designed, when viewed from below to represent *Bunjil*, the Eaglehawk, gliding with wings outstretched.

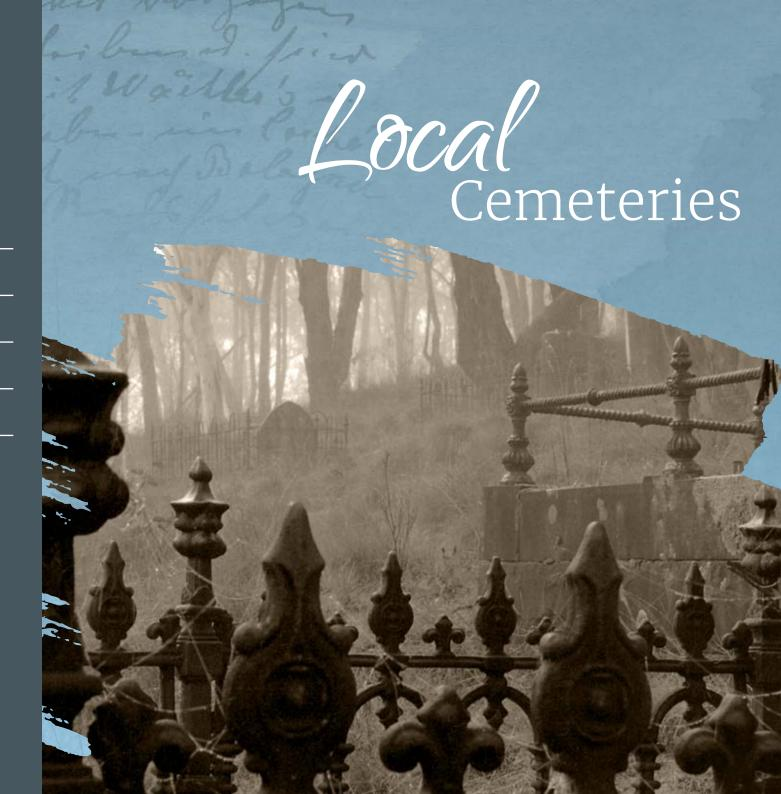








- 6 Arthurs Creek Cemetery
- 7 Eltham Cemetery
- 8 Hurst Family Cemetery
- 9 Kangaroo Ground Cemetery
- 10 Nillumbik Cemetery
- 11 Queenstown Cemetery



Arthurs Creek

Arthurs Creek Rd, Arthurs Creek

Arthurs Creek Cemetery was originally a private cemetery for the squatter Reid family.

The first person buried there was Agnes Reid in 1847. For many years, the cemetery was referred to locally as the *Hazel Glen Cemetery*. It was gazetted in 1867 and known as *Linton Cemetery* until 1926 when it became *Arthurs Creek Public Cemetery*.




Eltham

Mt Pleasant Rd, Eltham

The Cemetery was established in 1858 by the *Eltham Cemetery Trust*.

The working cemetery is set in natural bushland adjoining Montsalvat and is the resting place of many pioneering and well-known locals including Sir William Irvine, a former Premier and Chief Justice of Victoria.

Sculptures that sit throughout the cemetery grounds are by local artists, commissioned by the *Eltham Cemetery Trust*. They are part of the Trust's vision to offer the community a fresh and unique relationship to the cemetery.






Hurst Family

Graysharps Rd, Hurstbridge

In 1866 the manager of the *Allwood* cattle run, Henry Hurst, died and was buried on the run. Friends and neighbours donated money to the Hurst family for his gravestone.

His father, Robert Hurst, purchased the Allwood run in 1868 and Henry's burial site became the *Hurst Family Cemetery.* There are nine Hurst family member burials recorded; the last was that of Frederick Hurst (Henry's brother) in 1927. Since then several other family members have had their ashes scattered there.




Kanoaroo Ground

545 Eltham-Yarra Glen Rd, Kangaroo Ground

The Kangaroo Ground Cemetery is the oldest working cemetery outside of Melbourne.

The first person buried there was nine year old Judith Furphy in 1851. Judith was the younger sister of John and Joseph Furphy. John was the maker of the popular Furphy water-cart, and Joseph (aka Tom Collins) wrote the novel, *Such is Life*.






Millumbík

35 Main St, Diamond Creek

Established in 1867, the Nillumbik Cemetery contains the graves of many of the area's pioneering families.

Also buried in the cemetery are football legend, Gordon Coventry, and literary icon, Alan Marshall, whose grave features a large rock marker. The cemetery is still operational.






Queenstown

70 Smiths Gully Rd, Smiths Gully

Queenstown Cemetery is a pioneer cemetery established during the gold rush of the 1850s.


It is located at the site of the first mining village of the *Caledonia Diggings*. It is estimated that more than 380 people have been buried at the cemetery but no plan or map of the area has been found.

The last burial took place in 1981. The cemetery includes numerous unmarked graves of Chinese miners.





- 12 Alistair Knox Park
- 13 Arthurs Creek Mechanics Institute
- Christmas Hills Mechanics Institute
- 15 Eltham Justice Precinct
- 16 Flying Squirrel Hotel
- Monash Bridge
- 18 Maroondah Aqueduct, Research
- 19 Plenty Heritage Park
- 20 St Andrews Hotel
- 21 St Andrews School & Wadambuk
- 22 St Margaret's Anglican Church
- 23 Sugarloaf Reservoir



Alistair Knox Park

829 Main Rd, Eltham

The park is named after Alistair Knox, a key figure of the Australian modern mudbrick and environmental building movement.

The park and the lake within were designed by four of the major forces in the urban bush landscape movement: *Gordon Ford, Peter Glass, Alistair Knox* and *Ivan Stranger*.

The hills and lakes are part of a man-made landscape skilfully blended with the natural environment. The park has a National Trust landscape classification and is protected by a Heritage Overlay.







Arthurs Creek Mechanics Institute

906 Arthurs Creek Rd, Arthurs Creek

The Arthurs Creek Mechanics' Institute and Free Library opened on 2 September 1887 with a grand concert and ball. The occasion attracted 40 couples who danced to a program of 21 dances until after five the following morning.

The hall has been a focal point for many different organisations over the years including the *Arthur's Creek Brass Band* and the *Arthur's Creek Fruit Growers Association*. The building continues to be used as a community venue for local events.



Open for bookings



Chrístmas Hills Mechanics Institute

787 Ridge Rd, Christmas Hills

The Christmas Hills Mechanics' Institute Hall and Free Library was built in 1877, on the site of what is now the sailing club on Ridge Road. In November 1893 the hall mysteriously burnt to the ground.

The community was keen to rebuild the hall but there were two differing views about where the new hall should be located. The two camps couldn't agree and one group started rebuilding the hall on the original site. The walls were up and the roof pitched, when one night the other group stole the roof. Eventually, the groups agreed to build the hall halfway between the two sites. The new hall was opened in 1895 with a ball and a concert.



Open for bookings



Eltham Justice Precinct

728 Main Rd, Eltham

Eltham Courthouse was built in 1860 and is one of only two intact examples in Victoria of a courthouse with a simple projecting entry design.

The courthouse and neighbouring police residence (1859) were built in response to the need for a lawful presence, given the population of 1000, and the numbers of people passing through to the goldmines. Police duties were transferred in 1961 to a refurbished house in Pryor Street and the courthouse closed in 1984. The buildings are used by various community groups including *Nillumbik U3A* and the *Eltham District Historical Society*.







Open by appointment

Flying Squirrel Hotel

SE corner Ridge & Muir Roads, Christmas Hills

within grounds of Sugarloaf Reservoir

With the discovery of gold in the late 1850s, the bush track through Christmas Hills became one of the busiest in the colony.

At one point in time there were 13 hotels between the Diamond Creek Bridge at Eltham, and the Yarra River at Yarra Glen. The Flying Squirrel Hotel was built by Robert and Martha Lorimer in 1865, and served as the area's first post office. The hotel was destroyed by a fire.





Monash Bridge

Hurstbridge-Arthurs Creek Rd, Hurstbridge

The Monash Bridge was the third bridge in the area built to cross the Diamond Creek; replacing a wooden trestle bridge built in 1895 by Jack McDonald.

The bridge was designed and constructed by the *Reinforced Concrete and Monier Pipe Construction Company* of which Sir John Monash was a partner. It was funded by the Shires of Eltham, Heidelberg and Whittlesea. The bridge was officially opened by Jas Rouget MLA *(Member of the Legislative Assembly)*, in November 1917.










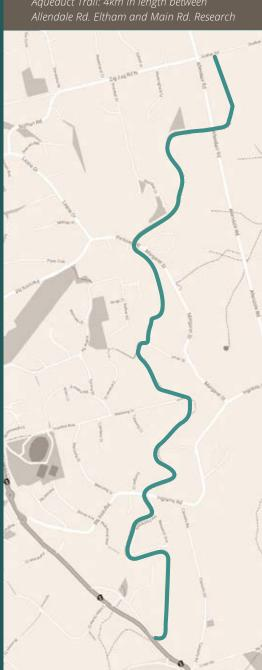
Maroondah Aqueduct, Research

For nearly 100 years the aqueduct supplied water to Melbourne, firstly from the Watts River near Healesville and later the Maroondah Reservoir.

Construction of the aqueduct began in August 1886. The system consisted of 25 miles of open cement and brick-lined channels. It was officially opened by the Governor of Victoria, the Earl of Hopetoun in February 1891. The system was decommissioned and replaced by underground pipes in 1978.

Today the unused channels remain largely intact and the access track is a popular walking and cycling path.







Plenty Heritage Park

109-115 Yan Yean Rd, Plenty

Plenty Heritage Park is made up of a small area of parkland, the Plenty CFA building, *Plenty Community Hall*, and the relocated *Plenty Methodist Church*.

The church was built by the people of Plenty during the 1920's and originally sat at the corner of River Avenue and Yan Yean Road. It was relocated to Plenty Heritage Park in 2018 due to the Yan Yean Road reconstruction and now serves as the home of the *Plenty Historical Society*.

Plenty Community Hall opened in 1931 and was a popular venue for dances.



Open for bookings





St Andrews Hotel

79 Burns St, St Andrews

The hotel is a significant entity in the town and has been the venue for entertainment and important functions.


The St Andrews Rural Fire Brigade recorded its first meeting at the hotel in 1916 and election polls were held in the hotel's Lodge Room in 1888.

Known currently as a venue for live music, the hotel also, in its early days, coroner inquests were held there and it doubled as the local morgue.

There is also rumour the hotel was used as a brothel, although this claim has never been confirmed... or denied.



Open daily from 11am



St Andrews School & Wadambuk Community Centre

35 Caledonia St, St Andrews

In 1858 the *Caledonia Common School no. 128* was opened in Smiths Gully. The school and residence was built in 1875 and relocated to Queenstown in 1882.

In 1983 a new school was built and the old school building became the St Andrews Community Centre (SACC). After the 2009 bushfires SACC was established as a relief centre. With fundsfromthe Victorian Bushfire Appeal, SACC was redesigned by architect, Gregory Burgess, and reopened as Wadambuk Community Centre in 2015. The building is also the home of St Andrews Historical Society.



Open for bookings





St Margaret's Anglican Church

79-81 Pitt St, Eltham

Designed by architect, Nathaniel Billings and built by George Stebbing, St Margaret's is an early example of polychrome brick work.

The church building was opened and dedicated in 1861 and consecrated in 1876.

A renovation in 2015 included increasing the size of the worship space, the addition of new technology, extra seating and extra amenities in the adjoining hall.



Open for regular services and bookings










Sugarloaf Reservoir Simpson Rd, Christmas Hills

Sugarloaf Reservoir was completed in 1981 to supplement Melbourne's domestic water supply.

It is fed by the Maroondah Aqueduct and the Yarra River. The site is a popular recreational venue for the local sailing club, canoers and anglers.

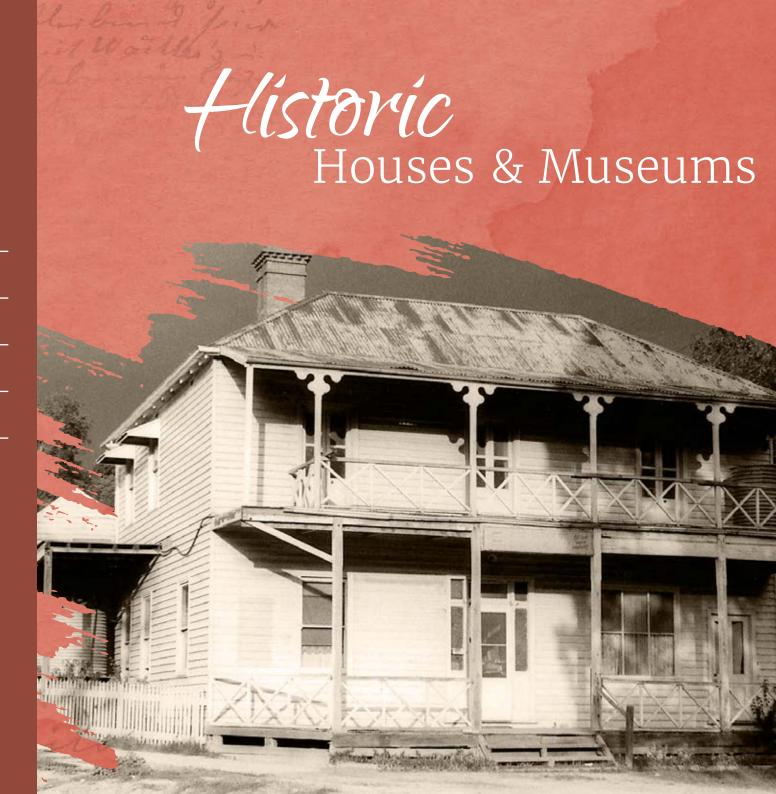


Open daily from 8.30am



24 Allwood House

- 25 Andrew Ross Museum
- Edendale Farm
- 27 Ellis Cottage
- 28 Shillinglaw Cottage
- 29 Yarrambat Heritage Museum



Allwood House

901 Main Rd, Hurstbridge


In 1894 *Allwood House*, a Victorian weatherboard dwelling, was moved to its present site and refurbished by local builder and orchardist, Charles Verso, for the Hurst family.

In 1897 it became the home of Frances Ellen Hurst and her husband William (Bill) Gray. Bill Gray developed the extensive *Allwood Nurseries* and exported fruit trees playing an important role in the area's fruitgrowing industry.

Allwood House was purchased by Eltham Shire Council in 1994 and has since been used as a neighbourhood house.



Open for courses and bookings







Andrew Ross Museum

Eltham-Yarra Gled Rd, Kangaroo Ground opposite the General Store

The Andrew Ross Museum was founded in 1993. It is located in the original heritage-listed teachers' residence of Kangaroo Ground Primary School.

In 1851 the school's first headmaster, Andrew Ross, was appointed. Over twenty years Ross established the Evelyn Commercial, Agricultural and Industrial School, the Kangaroo Ground Post Office Store and Hotel, and the Evelyn Observer newspaper. The museum contains a large photographic collection and numerous document displays.



Open Thurs 10am-noon, Sun by appointment







Edendale Farm

30 Gastons Rd, Eltham

Edendale Farm was originally part of a 51 acre site purchased by Henry Stooke in 1852.

Thomas Cool, manager of the *Victorian Coffee Palace*, purchased the site in 1896 and built the homestead in the same year. Eltham Shire Council purchased the property in 1970 and established an animal pound and nursery. In the late 1980s the site became a community farm. In 2000 it was transformed into a community environmental education centre and indigenous plant nursery.



Open daily 9.30am-4.30pm







Ellis Cottage 10 Nillumbik Square,


10 Nillumbik Square, S Diamond Creek access via Memory Lane

Ellis Cottage was built out of uncut local stone circa 1865 by William Ellis, who with his nephew Nathaniel Ellis, established a model farm of 150 acres on the site known as Ellis Park.

In 1850 William Ellis purchased a large portion of land between Diamond Creek and Wattle Glen. A successful farmer and businessman, Ellis also purchased land in Yarra Glen, Diamond Creek, Woodstock and Greensborough. The cottage and grounds houses the *Nillumbik Historical Society's* collection of historic photographs and documents of pioneering families from the area.



Open 2pm-4pm first Sun of the month except January







Shillinglaw Cottage 4 Panther Place, Eltham


Shillinglaw Cottage was built in the 1860s by Thomas Cochrane, in conjunction with George Stebbing, local pioneer builder.

Stebbing was responsible for building a number of other important buildings in the area, including the *Uniting Church* and *St Margaret's Church*.

Shillinglaw Cottage is constructed from hand-made bricks using an unusual design featuring burnt header bricks throughout the façade. It was originally built on the site of the former Eltham Shire offices but was relocated and rebuilt on its present site in 1964–65.



Open daily from 8.30am for breakfast & lunch



Varrambat Heritage Museum

Yarrambat Park, Yan Yean Rd, Yarrambat

The Yarrambat Heritage Museum is located at Yarrambat Park on the site of the 150 year old Len Young Wool Shed.

The museum contains wool bailing equipment, an operational historic gold-mine battery and the first classroom from *Yarrambat Primary School*

The *Yarrambat Historical Society* hosts an annual Open Day in October.



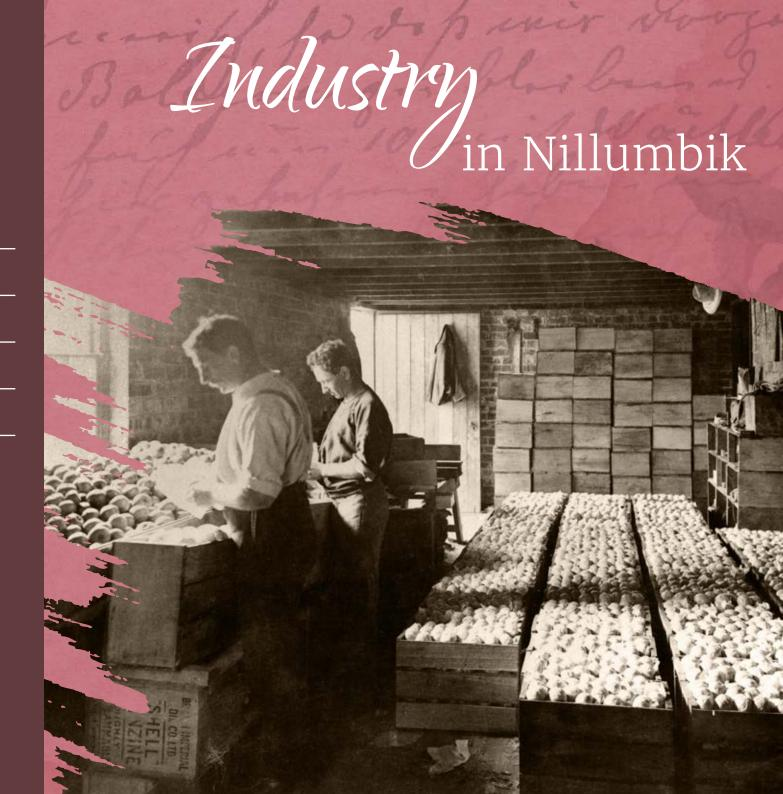
Open by appointment







- 30 Batman Tree
- 31 Charnwood
- Golden Mines
- 33 St Andrews Market
- Trestle Bridge & Railway
- Union & Diamond Creek Mines




Batman Tree

Access from laneway off Corowa Crescent, opposite Warool Court, turn right along Plenty River

In 1841, the Flintoff brothers bought several apple trees from the estate of Melbourne pioneer, John Batman for £1 each.

The Flintoffs then started their own orchard on their Greensborough property.

The Batman tree was planted on its current site in the early 1840s. It is believed to be the last surviving apple tree from Batman's orchard.






Charnwood

Arthurs Creek

Charles Draper was a pioneer fruit grower in the district. In 1862 he was one of the first selectors to acquire land in Arthurs Creek, which he named *Charnwood* after Leicestershire, England where he grew up.

In the 1880s the Arthurs Creek district became a major source of Melbourne's fruit supply. Around 1870, in conjunction with other committee members of the Horticultural Society of Victoria, Draper introduced the Jonathan variety of apple from America under the name of Marstons Red Winter.









Golden Mines

Yan Yean Rd, Yarrambat

Mining activities in the area date back to the late 1800s when hundreds of Chinese miners searched for gold on the banks of Plenty River.

One popular area was known as *Smuggler's Gully*, which is now part of Plenty Gorge Park. During the 1940s–50s there were four goldmines in Yarrambat: *Golden Crown, Golden King, Golden Stairs* and *Golden Gate*.

The Golden King mine was the last to close in 1984.











St Andrews Community (Market


Kangaroo Ground-St Andrews Rd, St Andrews

Legend has it that the market was started when local musician Wally Johnson, cowriter of the folk song *Give Me A Home Among the Gum Trees*, walked across the road from the St Andrews Hotel to busk outside the community hall.

Since 1971, the market has offered alternative culture, crafts, art and accessories as well as organic vegetables and food. The market runs most Saturdays and at its busiest times can have more than 100 stalls and attract 1000 people.



Open 9am-2pm Sat, except fire ban days



Trestle Bridge & Railway

Panther Place, Eltham

The trestle rail bridge was built in 1901–02 and is the only railway bridge of predominantly timber construction still in use as part of Melbourne's metropolitan railway network.

The train line was extended to Hurstbridge in 1912 mainly due to the needs of the fruit growing industry which was rapidly expanding at the time.












Union Mine & Diamond Creek Mine

Fraser St, Diamond Creek

In 1862 gold was discovered in Diamond Creek on the top of Fraser Street on land owned by Dr Phipps.

In 1868 a shaft was sunk from the top of the hill (Diamond Creek Mine) and mining also commenced at the bottom of the hill (Union Mine). Over 50 years the mines; run as separate companies, and together by Diamond Creek Gold Mining Company; experienced both success and failure. At the mine's peak the shaft reached a depth of 350 metres, employed 200 men in continuous shifts and raised gold to the today's equivalent value of \$2,000,000 a year. In 1915 a fire burnt out the workings of the Diamond Creek Mine and also affected the Union mine's infrastructure.










- 36 Christmas Hills War Memorial
- 37 Diamond Creek War Memorial
- 38 Eltham Avenue of Honour
- 39 Eltham War Memorial
- 40 Hurstbridge Memorial Park
- Panton Hill Firefighters Memorial Park
- 42 Plenty War Memorial Gates
- 43 Kangaroo Ground War Memorial Park
- 44 Strathewen Bushfire Memorial
- The Blacksmiths' Tree



Christmas Hills War Memorial

Cnr. Ridge Rd. & Eltham-Yarra Glen Rd, Christmas Hills

The memorial is a concrete obelisk unveiled in 1921 and funded by donations from the local community.

Ten men from Christmas Hills served in World War One: two were killed in action and most who returned suffered from their injuries for the rest of their lives. The memorial was renovated and new interpretive signage installed in 2015 with funding from the Australian Government's ANZAC Centenary Local Grants Program.





Diamond Creek War Memorial

Reserve Circuit, Community Centre, Diamond Creek

The memorial is a polished red granite column surmounted by an urn.

It was originally dedicated in 1921, at the intersection of Collins and Main Streets, as a World War One memorial to the fallen of Diamond Creek.

The memorial was rededicated at its current location in 1996 to commemorate Australian servicemen and women who have lost their lives in all wars and conflicts.





Eltham Avenue of Honour

Main Rd, Eltham

The Avenue of Honour was first instigated by Eltham's *Welcome Home Committee* who raised over £74 for the cost of trees, plaques and tree guards.

Over 100 trees were planted during 1916–17. The Committee also presented each local enlistee with a leather wallet to hold tobacco or a notepad. The Avenue of Honour extends along Main Road, between Dalton and Pitt streets and new interpretive signage was installed in 2015 with funding from the Victorian Government's Restoring War Memorials and Avenues of Honour Grants Program.





Eltham War Memorial

903 Main Rd, Eltham

The focus of this living memorial was to benefit the children of the Shire, "a constant reminder to us of those who fought for us and the little ones for whom they fought and died."

It took the form of an Infant Welfare Centre (1952), a Pre-School (1956) and Children's Library (1961) later refashioned as the War Memorial Hall, complemented by the Memorial Garden and Memorial Gates.







Hurstbridge Memorial Park

Graysharps Rd, Hurstbridge

In 1920 the *Hurstbridge Progress* Association decided that a tangible, lasting memorial to all those who served in the First World War was needed.

The idea of a sporting, recreational park was agreed on and *Hurstbridge Memorial Park Committee*, which included local returned soldiers, was established. In 1921 a portion of Bob Sharps' orchard was purchased and funds were raised for its construction.

The Park was opened in 1922. Celebrations included a picnic lunch and a large program of athletic events.











Panton Hill Tirefighters Memorial Park

6 Merritts Rd, Panton Hill

In the 1983 Ash Wednesday bushfires, five members of the Panton Hill Fire Brigade died in Upper Beaconsfield.

The memorial park in the centre of the Panton Hill Township pays tributes to those firefighters and provides a social venue to acknowledge the central role of the Brigade in bringing the community together. At the Fire Station, at right angles to the row of pegs on which the firefighters hang their helmets and jackets, there is a polished plank of wood with five empty pegs and a simple plaque for each of the firefighters who lost their lives.






Plenty (Nar Memorial Gates

Memorial Drive, Plenty

The gates of the Plenty War Memorial Park were erected in 1951 in memory of local residents who served during World War One and World War Two.

Plaques commemorating service in Korea, Malaysia, Vietnam and other recent conflicts have been added. Over the years, the volume of traffic entering the park increased and the gates were damaged. The *Plenty Historical Society* restored the gates and they were rededicated in November 2009.







Kangaroo Ground War Memorial Park


385 Eltham-Yarra Glen Rd, Kangaroo Ground

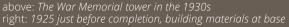
Established in memory of the fallen of the Great War, this area was originally known as *Memorial Park*. In 1918 Shire President Robert White and Councillors of the Shire of Eltham instigated the purchase of the original two acres of land from the Mess Brothers.


The Shire of Eltham War Memorial was built by George Rousell in 1926 from stone quarried from Dr Ethel Osborne's property in Kangaroo Ground. The £100 required to build the tower was raised by the community of the Shire of Eltham.

The Governor-General of Australia, Lord Stonehaven unveiled the *Plaque* to the Fallen and opened the memorial tower on Armistice Day 11·11·1926 in front of a crowd of 1500 people.









SOLDIERS' WAR MEMORIAL

UNVEILED 11-11-26.


Strathewen Community Bushfire Memorial

Peter Avola Pavilion 160 Chadds Creek Rd, Strathewen

The memorial is dedicated to the memory of the people who perished in the Black Saturday bushfires of 2009.

The memorial consists of four circles, each representing a theme of beauty, loss, rebuilding and rejuvenation. Designers from Arterial Design and Urban Initiatives sourced individual stories from the community to create a collective voice. The memorial won the 2013 Australian Institute of Landscape Architects (AILA) Victoria President's Award.









The Blacksmiths' Tree

Peter Avola Pavilion 160 Chadds Creek Rd, Strathewen

Forged by hundred of blacksmiths across the world, the Blacksmiths' Tree represents the spirit of hope and renewal following the devastating 2009 Victorian Bushfires.

The Australian Blacksmiths Association (Victoria) invited blacksmiths to contribute to the creation of the ten metre stainless steel and copper gum tree in 2009. Blacksmiths from over 23 countries forged leaves for the tree and volunteer welders pieced 3500 leaves and hundreds of branches together over five years. The Blacksmiths' Tree was erected on 14 February, 2014.



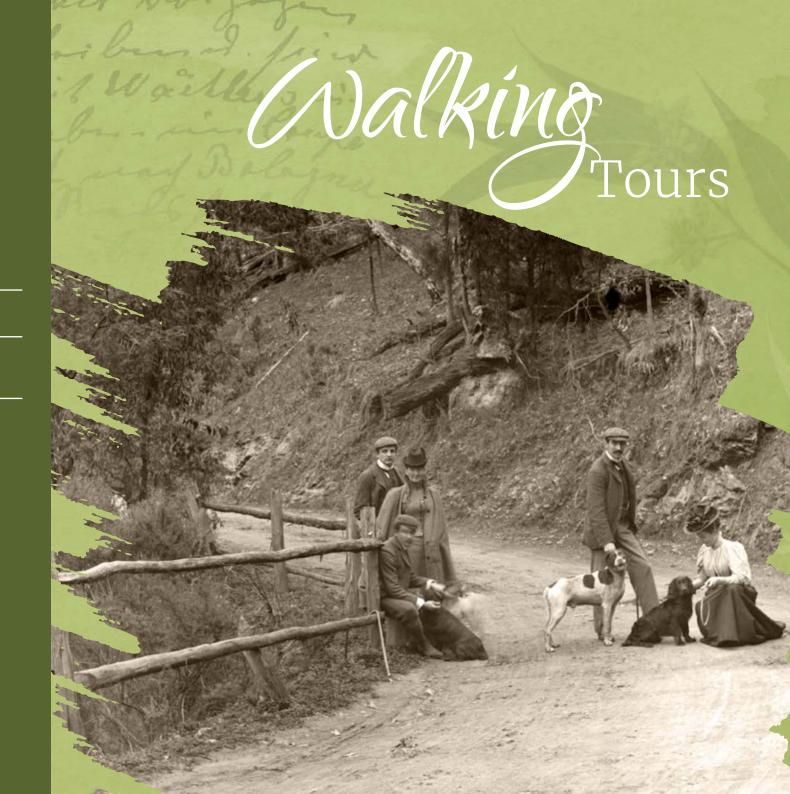








- 46 Hurstbridge Heritage Trail
- 47 Gawa Resource Trail
- Smiths Gully–St Andrews Nature History Trail
- 49 Ye Olde Yarrambat Walk



Hurstbridge Heritage Trail

from 794 Main Rd, Hurstbridge

The Hurstbridge Heritage Trail has 30 sign-posted sites of historical significance in the Hurstbridge township area including the *Avenue of Honour* in Anzac Avenue, Dorset house site and Little Bank building.



The Hurstbridge Post Office was originally the office of the Evelyn Observer newspaper when the paper relocated from Kangaroo Ground.

Gawa Resource Trail

from 873 Eltham-Yarra Glen Rd, Watsons Creek

The 340 metre loop provides insight into how the Wurundjeri clan lived near the creek and used the land for food, medicine and clothes.

The trail introduces visitors to the indigenous flora and fauna, including manna gums, Lomandra (used to weave baskets) and wombat burrows.



Smiths Gully to St Andrews Nature History Trail

from Peter Franke Reserve car park to St Andrews

The trail follows the Smiths Gully Creek through the *Old Caledonia Gully* alluvial gold diggings of the 19th–20th Century.

The return walk is three kilometres.











Ye Olde Yarrambat (Nalk

from 474 Ironbark Rd, Yarrambat

The looped walk starting in the vicinity of the General Store explores the history of the old town along Ironbark Road.

The walk takes in 13 sites which link historic Yarrambat to today and include St Michael's Church, the historic oak tree, the Eltham & District Woodworkers and the original school house site.

Originally known as *Tanck's Corner,* Yarrambat was once a rich goldmining area.



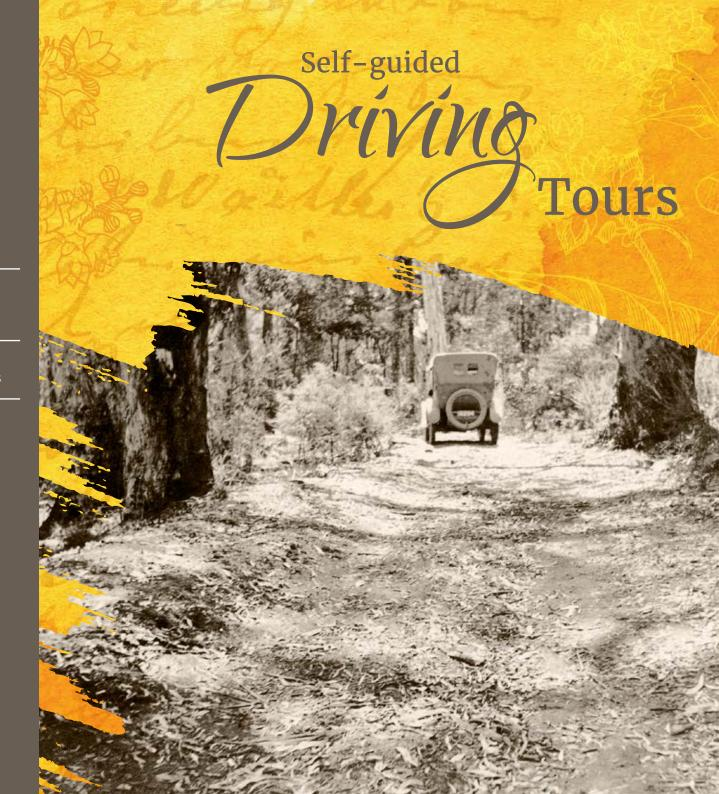
- South ELTHAM
- West & Central

 ELTHAM | KANGAROO GROUND | DIAMOND CREEK

 PLENTY | YARRAMBAT | HURSTBRIDGE
- East

 RESEARCH | KANGAROO GROUND | CHRISTMAS HILLS
- North

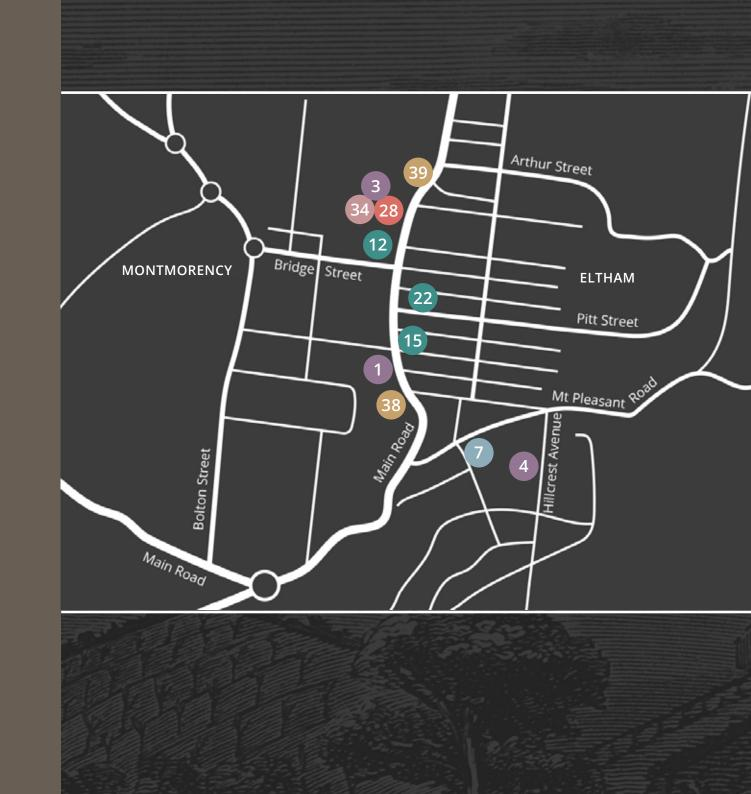
 PANTON HILL | ARTHURS CREEK | STRATHEWEN



V South Tour

ELTHAM
this tour can be walked

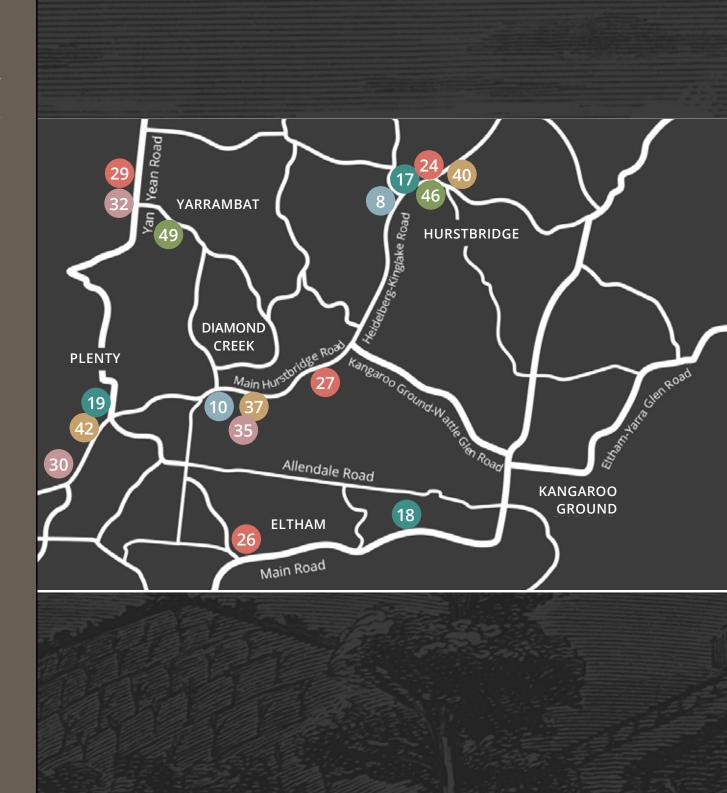
- 1 Victorian Artists Supplies
- 3 Eltham Library
- 4 Montsalvat
- 12 Alistair Knox Park
- 15 Eltham Justice Precinct
- 22 St Margaret's Anglican Church
- 28 Shillinglaw Cottage
- 34 Trestle Bridge & Railway
- 38 Eltham Avenue of Honour
- 39 Eltham War Memorial



(Nest & Central Tour)

ELTHAM | KANGAROO GROUND | DIAMOND CREEK PLENTY | YARRAMBAT | HURSTBRIDGE

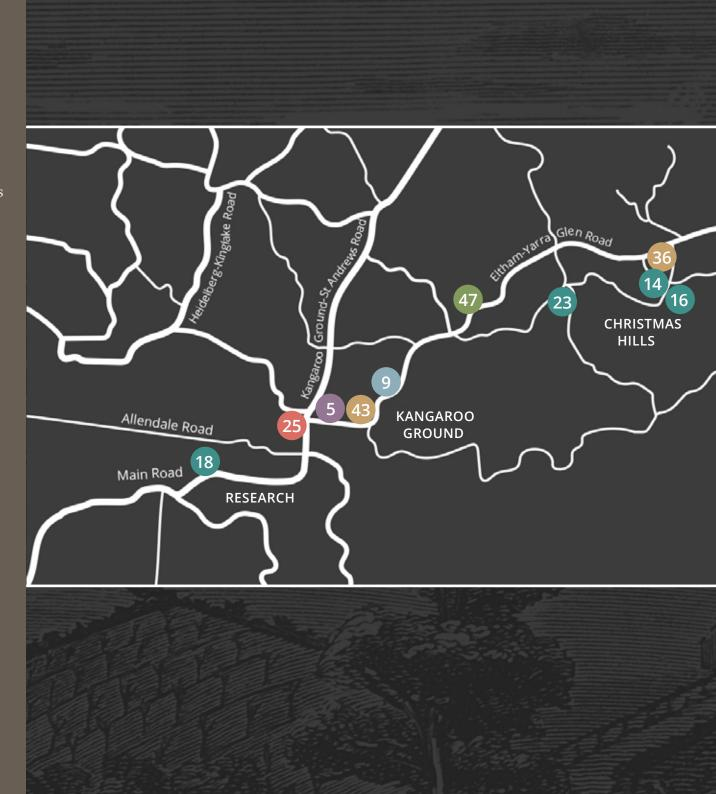
- 8 Hurst Family Cemetery
- 10 Nillumbik Cemetery
- 17 Monash Bridge
- 18 Maroondah Aqueduct, Research
- 19 Plenty Heritage Park
- 24 Allwood House
- 26 Edendale Farm
- 27 Ellis Cottage
- 29 Yarrambat Heritage Museum
- 30 Batman Tree
- 32 Golden Mines
- 35 Union Mine & Diamond Creek Mine
- 37 Diamond Creek War Memorial
- 42 Plenty War Memorial Gates
- 40 Hurstbridge War Memorial Park
- 49 Hurstbridge Heritage Trail
- 49 Ye Olde Yarrambat Walk



> East Tour

RESEARCH | KANGAROO GROUND | CHRISTMAS HILLS

- 5 Moor-rul Viewing Platform
- Sangaroo Ground Cemetery
- 14 Christmas Hills Mechanics Institute
- 16 Flying Squirrel Hotel
- 18 Maroondah Aqueduct, Research
- 23 Sugarloaf Reservoir
- 25 Andrew Ross Museum
- 36 Christmas Hills War Memorial
- 43 Kangaroo Ground War Memorial Park
- 47 Gawa Resource Trail



A Morth Tour

PANTON HILL | ARTHURS CREEK | STRATHEWEN

- 2 Dunmoochin
- 6 Arthurs Creek Cemetery
- 11 Queenstown Cemetery
- 13 Arthurs Creek Mechanics Institute
- 20 St Andrews Hotel
- 21 St Andrews School & Wadambuk
- 31 Charnwood
- 33 St Andrews Community Market
- 41 Panton Hill Firefighters Memorial Park
- 44 Strathewen Bushfire Memorial
- 45 The Blacksmiths' Tree
- 48 Smiths Gully–St Andrews Nature History Trail



Photographic Acknowledgements



Arts & Culture

Walter Withers in his studio at his home, Eltham, circa 1900s

Shire of Eltham Pioneers Photograph Collection Yarra Plenty Regional Library in partnership with Eltham District Historical Society

Withers, Walter; **The Storm,** 1896 Art Gallery of NSW

2 Dunmoochin

Brown, M.; Home of Clifton Pugh, artist, Arthur's Creek, Victoria, 1961

National Archives of Australia NAA: A1200, L40963

Brown, M.; Clif in his Studio, Victoria, 1961 National Archives of Australia NAA: A1200, L40962

Brown, M.; Clifton and family, Dunmoochin, Victoria, 1961 National Archives of Australia NAA: A1200, L40961

Pierse, Simon; *Pugh's House and Courtyard, Dunmoochin,* 2001

Pugh, Clifton; *Mural on Long Gallery, Dunmoochin* Dunmoochin Foundation

Clifton Pugh painting a portrait of Dame Mabel Brooke, 1970

Shire of Eltham Pioneers Photograph Collection Yarra Plenty Regional Library in partnership with Eltham District Historical Society

Pugh, Clifton; *Prue*, 1988, oil painting Dunmoochin Foundation

Pugh, Clifton; **Owls in the Night,** 1986, screenprint Dunmoochin Foundation

Pugh, Clifton; *Self Portrait,* 1985, oil painting & collage
Dunmoochin Foundation

Clifton Pugh's Dunmoochin (with Hooper the Wombat), 1972 The Age, Melbourne

Burton, Mirranda.; **Excellent Digger,** scratchboard illustration, 2020

Burstall, Tim.; still from Sebastian the Fox, ep. 8 The Painter, 1963 Eltham Film Productions

3 Eltham Library

Eltham Library, 1994 Yarra Plenty Regional Library

Eltham Library Under Construction, 1993 Yarra Plenty Regional Library

Eltham Library Plans, Eltham Library exteriorGregory Burgess Architects

Eltham Library interiorGregory Burgess Architects

Children's Courtyard leavons Landscape Architects

4 Montsalvat

Montsalvat Great Hall, 2008 Field of Vision Photography

Caldwell, Bill.; **The Grand Hall, Montsalvat,** 1983, illustration
Eltham District Historical Society

Montsalvat Great Hall, circa 1970s Field of Vision Photography

Collins, John T; **Great Hall**, 1963 H95-200-1283 J. T. Collins Collection, La Trobe Picture Collection State Library Victoria

Weigand, Martin; Parsifal, 1930

Wilson, Michael; **A Currawong Takes Flight,** steel sculpture; photographed with Montsalvat Chapel by Peter Pidgeon, 2015
Eltham District Historical Society

Chapel images, Residents' Gallery, Barn, Upper Gallery

Field of Vision Photography

Collins, John T; Montsalvat Swimming Pool, 1963 H95.200/1297

J. T. Collins Collection, La Trobe Picture Collection State Library Victoria

Skipper, Myra; **The Wave**, enameled brooch, 1986 photographer, Silvi Glattauer Nillumbik Shire Council

Tucker, Albert; **Matcham Skipper at Montsalvat,** circa 1939-45 H2010.72/11 State Library Victoria

Matcham Skipper at work, circa 1970 Shire of Eltham Pioneers Photograph Collection Yarra Plenty Regional Library in partnership with Eltham District Historical Society

The Gatehouse, The Long Gallery Eltham District Historical Society

Collins, John T; **Montsalvat (Great Hall),** 1977 H95.200/1286 J. T. Collins Collection, La Trobe Picture Collection State Library Victoria

Royal Insurance Building, Collins Street, 1909 collection of Peter Maltezos www.thecollectormm.com.au

Tucker, Albert; Views of Buildings at Montsalvat (Great Hall under construction), circa 1939-45 H2008.98/177 State Library Victoria

All additional photos by Amanda Grant, Rare Metal Design

Local Cemeteries

*Mainka, Ern, Winter in Queenstown*State Library Victoria

6 Arthurs Creek Cemetery

Agnes Reid, Patrick Reid Peter Nankervis

Charles Draper, aged 80, 1905 Fay Thomas Collection, Yarra Plenty Regional Library

Charles Draper Grave sitePeter Nankervis

Peter Brock, Austin Seven, Peter Brock, Austin 30 Victory Lap courtesy of Lewis Brock

7 Eltham Cemetery

Wilson, Michael; Black Prince Cicada, 2017

Detoma, Linda; Lascelles, Nerina, **Our Eltham, Artistic Recollections,** 2017

8 Hurst Family Cemetery

Calvet, Samuel; Henry Hurst, 1866 wood engraving IMP27/10/66/356 published in The Illustrated Melbourne Post, from a photograph by Fox, Alexander State Library Victoria Robert, Bruce, engraver, Gill, S. T, artist; **Capture of Burke the Bushranger**, 1866 IMP27/09/66/349 published in The Illustrated Melbourne Post, State Library Victoria

Women of the Hurst Family, 1910
Shire of Eltham Pioneers Photograph
Collection
Yarra Plenty Regional Library in partnership
with Eltham District Historical Society

9 Kangaroo Ground Cemetery

Burial of The Hon. Ewen Hugh Cameron, 1934 Andrew Ross Museum

Furphy Watertank

Fay Thomas Collection, Yarra Plenty Regional Library

Such is Life by Tom Collins, cover of 1945 edition

10 Nillumbik Cemetery

Nillumbik Cemetery Gate

Michael Aitken Collection Eltham District Historical Society

Mr Weekes Coaches and Cemetery Gates

Nillumbik Historical Society

Alan Marshall

Shire of Eltham Pioneers Photograph Collection Yarra Plenty Regional Library in partnership with Eltham District Historical Society **Gordon Coventry,** 1934 Wikimedia Commons, the free media repository

11 Queenstown Cemetery

Ah Yet, Queenstown Miner, circa 1925 Shire of Eltham Pioneers Photograph Collection Yarra Plenty Regional Library in partnership with Eltham District Historical Society

Miners , Sutherland & Hart Mine Panton Hill, circa 1870s
Nillumbik Historical Society

All additional photos by Amanda Grant, Rare Metal Design

Living in Nillumbik

F. G. Hurst and Mrs. F. G. (Catherine) Hurst and grandchildren; Clarice, Georgy and Sylvia Gray, Allwood House Shire of Eltham Pioneers Photograph Collection Yarra Plenty Regional Library in partnership with Eltham District Historical Society

12 Alistair Knox Park

Burtt, Cliff; Classical Landscape, steel sculpture

Fries, Ernst; Surveyor of Suburban Environs, stainless steel sculpture

Alistair Knox

Shire of Eltham Pioneers Photograph Collection Yarra Plenty Regional Library in partnership with Eltham District Historical Society

13 Arthurs Creek Mechanics Institute

Arthurs Creek Mechanics Institute, 2000 and 1960s Peter Nankervis

Decorations for Verso-Murphy Wedding, 1925. Peter Nankervis

14 Christmas Hills Mechanics Institute

Pidgeon, Liz; **Christmas Hills Mechanics Institute,** 2014 Yarra Plenty Regional Library

Butler, Graeme; Harold Muir Hall, 2005

Xmas Hills Monthlies, hand printed poster, 1977 collection of Hugh McSpeddon

15 Eltham Justice Precinct

Prior, Tom; Police House, Main Road Eltham, circa 1890s Eltham District Historical Society

Snow, Alfred T; **Drawings for the Eltham Courthouse,** 1859 Extracted from the *Justice Precinct, Eltham, Victoria: Conservation Management Plan,* prepared by the Department of Sustainability and Environment, 2006

17 Monash Bridge

Opening of the Monash Bridge, 1917 Shire of Eltham Pioneers Photograph Collection Yarra Plenty Regional Library in partnership with Eltham District Historical Society New Bridge at Hurst Bridge, 1917

Shire of Eltham Pioneers Photograph Collection Yarra Plenty Regional Library in partnership with Eltham District Historical Society

State Monier Pipes & Reinforced Concrete Works, advertisement in Building newspaper, January 12, 1931

Testing Hurst Bridge, 1917 obj-2353695364 & obj-2353694846 Papers of Sir John Monash, National Library of Australia

Monash Bridge, Ribbon Cutting, 1917 Allwood House

The Old Bridge, Hurst Bridge obj-2353695103 Papers of Sir John Monash, National Library of Australia

18 Research Aqueduct

Research Aqueduct

Shire of Eltham Pioneers Photograph Collection Yarra Plenty Regional Library in partnership with Eltham District Historical Society

Parsons Road Bridge over the Aqueduct Eltham District Historical Society

Ingrams Road Bridge over the Aqueduct, circa 1986 Eltham District Historical Society

19 Plenty Heritage Park

McPhillips, Sean; **Plenty Church, refurbished & relocated,** 2018 Mighty Films courtesy of Major Road Projects Victoria

Relocation of the Former Methodist Church, Plenty, 2018RBA Architects + Conservation Consultants

Plenty Church as Sugabuds Gift Shop & Florist, 2017 moko creative

Plenty Church, 1981 Yarra Plenty Regional Library

Plenty Church, 2002 Plenty Historical Society

Plenty Church, circa 1920s Plenty Historical Society

20 St Andrews Hotel

Seers Studios, **A survival of the good old coaching days at Queenstown, Victoria,** 1926 H18640 State Library Victoria

Eliza Smith

St Andrews-Queenstown Historical Society

St. Andrews, including St. Andrews Hotel with people standing on the veranda, horses and carriages and carts, child struggling with some papers on the road, 1910 H2009.61/12 State Library Victoria

M. P. O'Dea St Andrews Hotel, circa 1928 St Andrews-Queenstown Historical Society

St Andrews Hotel, circa 1930s St Andrews-Queenstown Historical Society

St Andrews Hotel, advertisement in Broad Bent's Standard Official Road and Railway Guide to Victoria—50 miles from Melbourne, circa 1935

21 St Andrews School

Queenstown (St Andrews) School circa 1905 Shire of Eltham Pioneers Photo Collection Yarra Plenty Regional Library in partnership with Eltham District Historical Society

Wadambuk Plans

Gregory Burgess Architects

22 St Margaret's Anglican Church

St Margaret's Church of England Michael Aitken Collection, Eltham District Historical Society

Billing, Nathaniel; Original design sketch of St. Margaret's, 1860 Eltham District Historical Society

Skipper, Matcham; Crucifix

23 Sugarloaf Reservoir

Wallis, Ric; Images of Sugarloaf Reservoir, 2011 Melbourne Water

Sugarloaf Reservoir, under construction, 1980 Yarra Plenty Regional Library

All additional photos by Amanda Grant, Rare Metal Design

Historic Houses & Museums

Collins, John T; **Hurstbridge. Old Inn. (Dorset House),** 1969 H97.250/1034A

J. T. Collins Collection, La Trobe Picture Collection, State Library Victoria

Jones, Albert; **View of Hurstbridge and surrounds from Thorns Hill,** circa 1914 H82.184/112 State Library Victoria

24 Allwood House

Hurst Family outside Allwood House, circa 1890s Shire of Eltham Pioneers Photograph Collection Yarra Plenty Regional Library in partnership with Eltham District Historical Society

Allwood House, circa 1900s Allwood House

Allwood House with small child on trike Allwood House

Original Allwood House, 1838 Allwood House

Palms at Allwood House
Allwood House

Little Bank Building on Main Road, 1970 Allwood House

25 Andrew Ross Museum

Rear of Kangaroo Ground School with teacher's residence attached, circa 1929 Andrew Ross Museum

Kangaroo Ground School, 1879 Andrew Ross Museum

Andrew Ross Museum, 2014 Andrew Ross Museum

Evelyn Observer and Bourke East Record, edition 16 July 1907 National Library of Australia

26 Edendale Farm

Glattauer, Silvi; **Edendale Farm,** 2015 Nillumbik Shire Council

Trembath, Tony; **The Fences Act 1968,** 1989–1994 Nillumbik Shire Council

Anna Dalton painting 'A Summer's Walk 1923', 2020 Diamond Valley Artists Society

Delpoppolo, Goulianna; **Thanks a bunch,** 2020 Diamond Valley Artists Society

Jenkins, Ellen; **Look**, 2020, ceramic Diamond Valley Artists Society

Animals of Edendale Farm Nillumbik Shire Council

Glattauer, Silvi; Nursery, Fiona Watering, 2015 Nillumbik Shire Council

McKenzie, Stephen; Alfresco café, 2019 Nillumbik Shire Council

Glattauer, Silvi; **Indigenous Plant Nursery,** 2010 Nillumbik Shire Council

View of Collins Street showing Town Hall and Victorian Coffee Palace, 1875 H36076 State Library Victoria

Victorian Coffee Palace, postcard circa 1904 collection of Peter Maltezos www.thecollectormm.com.au

*Interior, Edendale Farm, 2012*Nillumbik Shire Council

27 Ellis Cottage

Ellis Cottage Nillumbik Historical Society

Ellis Cottage chimney breast and fireplace Nillumbik Historical Society

Early image of Ellis Cottage with Peppercorn Tree Nillumbik Historical Society Jones, Albert; **Scenes from Diamond Creek,** circa 1912 (3 images)

Diamond Creek Show: Line of women some in riding habits, all on horseback, sitting side saddle H2007.130/74 Crowd gathered in paddock, horses and jockeys in foreground H2007.130/75 Elevated view of crowd gathered around track, horse race in progress H2007.130/76

Diamond Creek Races, article from Evelyn Observer 3 Feb 1893

28 Shillinglaw Cottage

State Library Victoria

Knox, Tony; **Shillinglaw Cottage at its original site, Eltham,** circa 1963 Eltham District Historical Society

John Cochrane in front of Shillinglaw Cottage, circa late 1800s

Eltham District Historical Society

Shillinglaw Cottage, Eltham Common, 1984 Eltham District Historical Society

Ebeli, John; **Beautiful Eltham,** 1986 Nillumbik Shire Council

Flavour of Eltham: recipes and other items collected by friends of the Shillinglaw Cottage, 1964, cover and selected pages
Eltham District Historical Society

29 Yarrambat Heritage Museum

Wood, Phillip; **Wool classing table**, 2018 Yarrambat Historical Society

Yarrambat Primary Schoolhouse, 2016 Yarrambat Historical Society

Tancks Corner School No. 2054, circa 1928 Yarrambat Historical Society

Headmaster James Sexton and Pupils at Yarrambat Primary School, circa 1937 Yarrambat Historical Society

All additional photos by Amanda Grant, Rare Metal Design

Industry

Apple Packing, Hurstbridge

Shire of Eltham Pioneers Photograph Collection Yarra Plenty Regional Library in partnership with Eltham District Historical Society

30 Batman Tree

Brown, R. G; **72 year old Apple Tree,** pictured: George Mitchell, Johannes Adam Bosch & Robert Emmet Whatmough, Leader Newspaper (Melbourne), 9th April 1910, p. 25 Greensborough Historical Society

Batman Tree in Flower Batman Tree in Summer

Greensborough Historical Society

Whatmough's Fancy, wax model of apple, 1875 1216779 Museums Victoria

Theodore Edward Flintoff Frederick Niven Flintoff Martin Batey

Greensborough Historical Society

Pioneer Children's Graves

Greensborough Historical Society

Descendants of Ellen & Charles Partington at Willis Vale, Greensborough, circa 1920s 344241 Museums Victoria

31 Charnwood

Draper, Bruce G; **Homestead and garden at 'Charnwood'**, 1922 www.upthecreekvictoria.com.au

Greenhouse probably at 'Charnwood' Arthur's Creek and Charles Draper, circa 1895 Fay Thomas Collection Yarra Plenty Regional Library Draper, Bruce G; Charnwood showing the remains of the stables and the kitchen block, 1968 www.upthecreekvictoria.com.au

Draper, Charles; **List of New Fruit Trees,** catalogue 1893 Collection of Bruce Draper www.upthecreekvictoria.com.au

32 Golden Mines

Golden Stairs Miners, 1946 Yarrambat Historical Society

Golden Stairs Mine diagram, 1925 Geological Survey of Victoria

Leslie 'Squizzy' Taylor under the alias of Leslie Grout, 1914 Central Register of Male Prisoners
VPRS515
Public Record Office Victoria

Golden King Battery

Yarrambat Historical Society

Wood, Phillip; Golden King Battery Drive, 2018 Yarrambat Historical Society

33 St Andrews Community Market

St Andrews Market Scenes

St Andrews Community Market

St Andrews Market, 1975

The Sun Newspaper St Andrews / Queenstown Historical Society

Wilkins, Michael; Pedigree TV Set, 2020

34 Trestle Bridge & Railway

Coop, George; Trestle Bridge, 1981 Shire of Eltham Pioneers Photograph Collection Yarra Plenty Regional Library in partnership with Eltham District Historical Society

35 Union Mine & Diamond Creek Mine

Diamond Creek Mine, circa 1890 Shire of Eltham Pioneers Photograph Collection Yarra Plenty Regional Library in partnership with Nillumbik Historical Society

Diamond Creek Main Shaft, circa 1915 Nillumbik Historical Society

Diamond Creek Mine diagram, 1914 Geological Survey of Victoria

Diamond Creek Mine, main shaft after fire, circa 1915

Yarra Plenty Regional Library in partnership with Nillumbik Historical Society

Union Mine, circa 1900s Nillumbik Historical Society

Union and South Union Quartz Mines Diamond Creek, engraving published by Ebenezer and David Syme, The Illustrated Australian—News for Home Readers, 1871 IAN30/01/71/36 State Library Victoria

Union Mine diagram, 1918 Geological Survey of Victoria

All additional photos by Amanda Grant, Rare Metal Design

Memorials

Shire of Eltham War Memorial Tower, circa 1930s Andrew Ross Museum

37 Diamond Creek War Memorial

Reeves Store (prev. Loyal Diamond Lodge Hotel) & WW1 War Memorial in original location Nillumbik Historical Society

38 Eltham Avenue of Honour

Dannenhauer, Roland; Forged Steel Poppy, 2015

39 Eltham War Memorial

Connor, Jim; Eltham War Memorial Gates, 2017 Eltham District Historical Society

Eltham Infant Welfare Centre from Eltham War Memorial Trust Booklet, 1954 Eltham District Historical Society

Eltham War Memorial Buildings, 1968 Eltham District Historical Society

Connor, Jim; **Eltham War Memorial Hall**, 2017 Eltham District Historical Society

War Memorial Obelisk 1914-1918, Cnr. Main Road and Bridge Street, 1919

Shire of Eltham Pioneers Photograph Collection Yarra Plenty Regional Library in partnership with Eltham District Historical Society

Unveiling War Memorial 1914-1918 by Sir William Irvine, Lieutenant-Governor of Victoria, 3 August 1919 Shire of Eltham Pioneers Photograph Collection Yarra Plenty Regional Library in partnership with Eltham District Historical Society

40 Hurstbridge War Memorial Park

Howlett, Kev; Hurstbridge War Memorial Park, 2017 Yarra Plenty Regional Library

Hurstbridge Cricket Club Hurstbridge Football Club, 1935 Tennis Playes at Hurstbridge, 1922 Allwood House

42 Plenty War Memorial Gates

Plenty Memorial Gates Dedication, 1951 Plenty Historical Society

43 Kangaroo Ground War Memorial Park

Shire of Eltham War Memorial Tower, circa 1930s Andrew Ross Museum

Soldiers' War Memorial Park, Shire of Eltham, Unveiled 11-11-26, postcard, 1926 H90.160/1057 State Library Victoria

Wilson, Drew; View from Observation Deck, 2020

View From War Memorial Tower, Kangaroo Ground Yarra Plenty Regional Library

Caretaker William 'Tiny' Carroll, with Joyce McMahon, daughter of the Shire secretary, at the tower, circa 1934
Eltham District Historical Society

Bishop, Herbert; Volunteer Motor Corp on an outing to Kangaroo Ground, circa 1916 H87.34/238 State Library Victoria

Dedication of Tower and Cottage, 1951 Eltham District Historical Society

Marriage of Robert White to Ruby McDonald, 1914 courtesy Marion White

44 Strathewen Bushfire Memorial

Strathewen Bushfire Memorial, 2016 (first image) Diana Robertson

Strathewen Bushfire Memorial, 2012 (all other images and diagrams) Arterial Design

45 The Blacksmiths' Tree

Blacksmiths' Tree at Night
Steel gumleaves forged by Henk Welton
Copper Leaf forged by Doug Tarrant

Trunk under the press, Overall Forge NSW, 2012
Davey press with Industrial Blacksmiths from
Overall Forge and Blacksmiths from the Australian
Blacksmiths Association (Victoria), 2012
Roland Dannenhauer and Bruce Beamish forging a
branch under the Bradley Hammer, 2012
Steven Nicholl forging a finial, 2015
Max from Alustain Installations, welding, 2013

Roland Dannenhauer forging a grassblade, 2015

International & Australian Leaves, 2009 all images courtesy Australian Blacksmiths Association (Victoria) and the Blacksmiths' Tree Project

All additional photos by Amanda Grant, Rare Metal Design

Walking Trails & Driving Tours

WALKING TRAILS

Christmas Hills Walking Group, circa 1886–1895 H81.155/19 Ramsay Family Collection State Library Victoria

46 Hurstbridge Heritage Trail

Hurstbridge Post Office Allwood House

Hurstbridge Post Office Eltham District Historical Society

*Hurstbridge Pony Express*Allwood House

48 Smiths Gully—St Andrews Nature History Trail

State Battery, Queenstown, 1919
St Andrews/Queenstown Historical Society

Opening of the State Battery, Queenstown, 1919 Shire of Eltham Pioneers Photograph Collection Yarra Plenty Regional Library in partnership with Eltham District Historical Society

49 Ye Olde Yarrambat Walk

Mattinbgn, **St Michaels Anglican Church**, 2015 Licensed under CC BY 3.0

DRIVING TOURS

Driving

Fay Thomas Collection, Yarra Plenty Regional Library

Maps

Eltham Hotel, circa 1900 Eltham District Historical Society

Jack the Post Office Dog, Were Street, Montmorency, circa 1940s

Shire of Eltham Pioneers Photograph Collection Yarra Plenty Regional Library in partnership with Eltham District Historical Society

Yarrambat / Tancks Corner Primary School, 1928 Yarrambat Historical Society

Hurstbridge Post Office
Eltham District Historical Society

Plenty River

Dorris McLaughlin Collection, Greensborough Historical Society

Peggy Studley Baker's Cart, Diamond Creek, 1944 Nillumbik Historical Society

West's Research Hotel, Main Road, Research, circa 1930

Shire of Eltham Pioneers Photograph Collection Yarra Plenty Regional Library in partnership with Eltham District Historical Society Jones, Albert; **Kangaroo Ground Hotel,** 1910 H2007.130/49 State Library Victoria

Christmas Hills Post Office

Shire of Eltham Pioneers Photograph Collection Yarra Plenty Regional Library in partnership with Eltham District Historical Society

Arthurs Creek Post Office, circa 1960s Eltham District Historical Society

Hemphills property, Strathewen, circa 1890 collection of Celeste Geer

St Andrews General Store, 1954 St Andrews/Queenstown Historical Society

Jones, Albert; **Panton Hill Hotel,** circa 1910–1930 H2007.130/22 State Library Victoria

All additional photos by Amanda Grant, Rare Metal Design

Historical Societies

& other Contributing Organisations

Nillumbik's local historical societies are volunteer organisations that celebrate and preserve the unique individual history of townships, districts and people in the Shire.

Andrew Ross Museum

www.andrewrossmuseum.org.au

Arthurs Creek Mechanics Institute

acmi1887.wixsite.com/acmi1887

/ArthursCreekHall

Eltham District Historical Society

www.elthamhistory.org.au victoriancollections.net.au/organisations/ eltham-district-historical-society#collection-records

f /elthamhistory

Friends of Kangaroo Ground War Memorial Park

kgtp.org

Greensborough Historical Society

www.greensboroughhistorical.org.au victoriancollections.net.au/organisations/ greensborough-historical-society#collection-records

Hurstbridge & District Historical Society

www.nillumbik.vic.gov.au/Planning-matters/ Planning-for-our-Shire/Heritage/Local-Historical-Societies

Nillumbik Historical Society nillumbikhistoricalsociety.blogspot.com

f /elliscottage

Nillumbik Reconcilliation Group

nrg.org.au

f /groups/nillumbikreconciliation

Plenty Historical Society

www.historyvictoria.org.au/directory/listing plenty-historical-society-inc

St Andrews - Queenstown Historical Society

www.standrewscommunitycentre.org/ st-andrewsqueenstown-historical-society

/St-AndrewsQueenstown-Historical-Society-1798870157048955

Warrandyte Historical Society

whsoc.org.au

f /warrandytehistoricalsociety

Yarrambat Historical Society yarrambathistoricalsociety.org.au

/yarrambathistoricalsociety

Yarra Plenty Regional Library

www.yprl.vic.gov.au

/YarraPlentyRegionalLibrary

Nillumbik Shire Council: Local History Groups

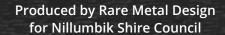
www.nillumbik.vic.gov.au/Planning-matters/ Planning-for-our-Shire/Heritage/Local-Historical-Societies

WikiNorthia

www.yprl.vic.gov.au

Wurundjeri Woi Wurrung Cultural Heritage Aboriginal Corporation

www.wurundjeri.com.au



Design & additional photography by Amanda Grant Additional text by Neil Grant

In grateful acknowledgment of the generous support of

Wurundjeri Woi Wurrung Cultural Heritage Aboriginal Corporation

Contributing Historical Societies

Yarra Plenty Regional Library







This project was made possible through the support of the Victorian Government and Public Record Office Victoria

Nillumbik Heritage Guide 2nd Edition
© Nillumbik Shire Council 2020

ISBN 978-0-9944867-7-6